Potentials for Territorial Co-operation with Western Balkans

19th - 20th of April 2010 in Maribor Slovenia

Territorial Cooperation Needs and Perspectives

Virna Bussadori





Territorial cooperation

Territorial co-operation is understood as the **development of joint activities** related to territorial development policies for areas belonging to various administrative jurisdictions.

Territorial cooperation is **particularly important along national borders**, but it is also relevant **between administrative units** of the same State.

The aim of territorial cooperation is to facilitate territorial integration and to promote more competitive and sustainable forms of territorial development than would result from individual, segmented territorial development policies without cooperation.

Territorial cooperation is driven by **public authorities** of the various levels, but it may associate other types of stakeholders.



European Conference of Ministers responsible for Spatial/Regional Planni

Territorial cohesion

The concept of territorial cohesion is an overarching objective of territorial development. It is generally considered as **complementary** to the objectives of economic and social cohesion and aims at promoting a harmonious and homogeneous development of the entire territory.

Territorial cohesion is a **multi-dimensional concept** with at least three main components:

- territorial quality: the quality of the living and working environment;
 comparable living standards across territories; similar access to
 services of general interest and to knowledge;
- territorial efficiency: resource-efficiency with respect to energy, land and natural resources; competitiveness of the economic fabric and attractiveness of the territory; internal and external accessibility; capacity of resistance against de-structuring forces related to the globalisation process; territorial integration and cooperation between regions;
- territorial identity: presence of "social capital", capability of developing shared visions of the future; local know-how and specificities; productive "vocations" and competitive advantage of each territory.

Spatial development glossary
European Conference of Ministers
responsible for Spatial/Regional Planning

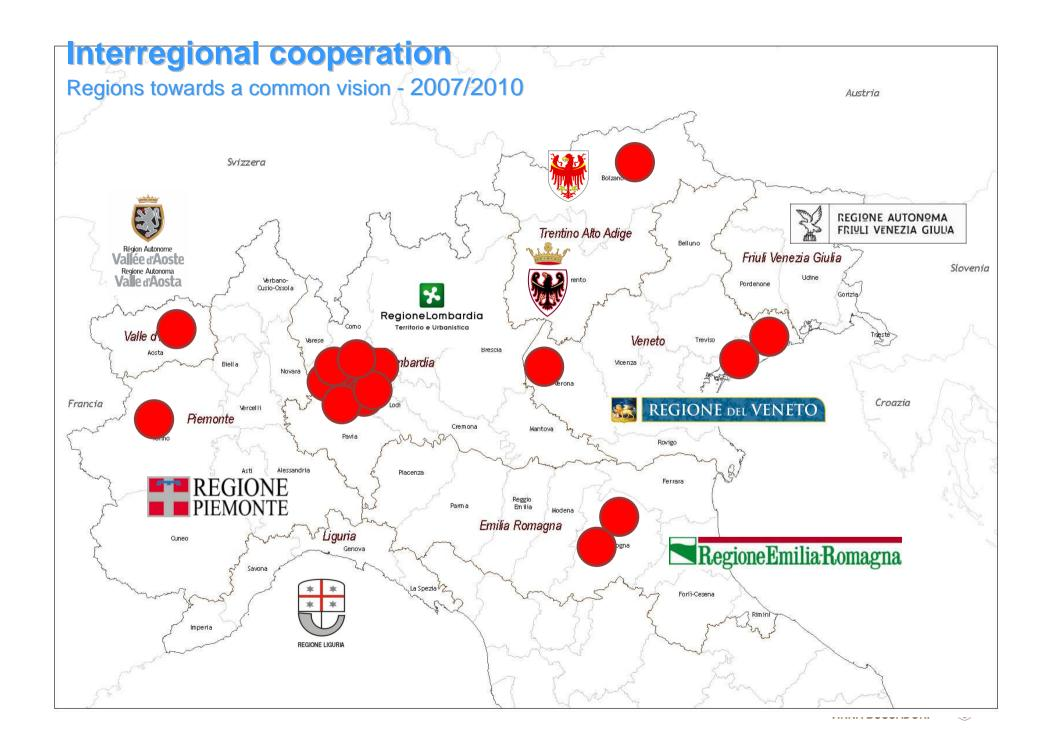
Spatial Planning towards Territorial Cohesion

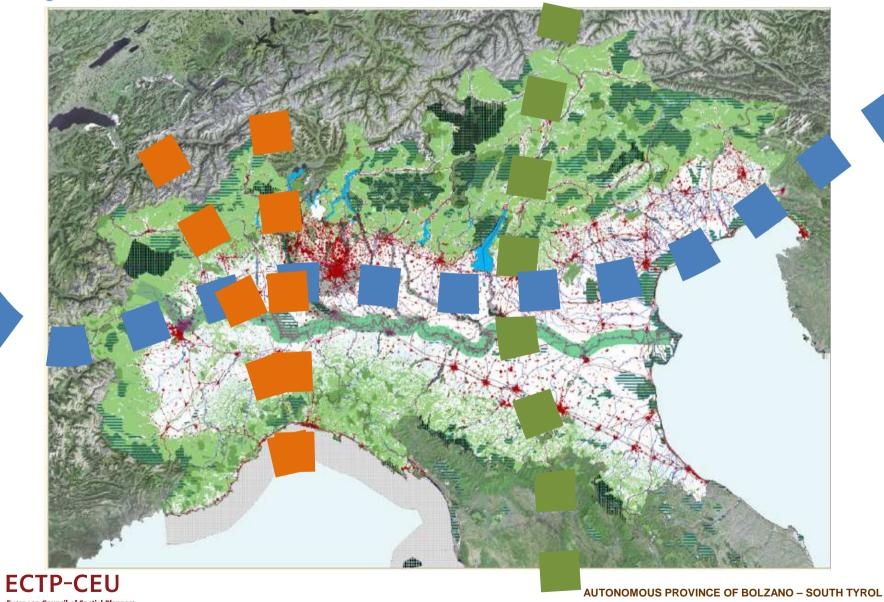
Organising the process - main steps

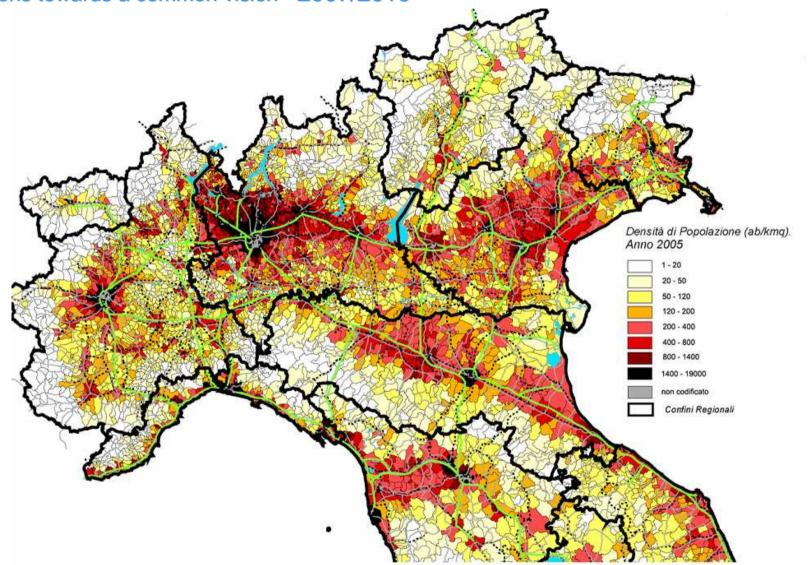
- Initiating an informal process towards a spatial vision
- Identifying (local endogenous key) factors for development
- Defining the relevant territory, regardless of administrative borders
- Inviting stakeholders
- Preparing groundwork for community involvement
- Organising the process
- SWOT analysis creating a common **understanding** and a common **jargon**
- Formulating main goals and targets in general terms
- Elaborating and evaluating different scenarios
- Agreeing on a preferred model: the common vision
- Supporting the decision-making process
- Preparing the action plan and the legal framework
- Communicating results and monitoring the process



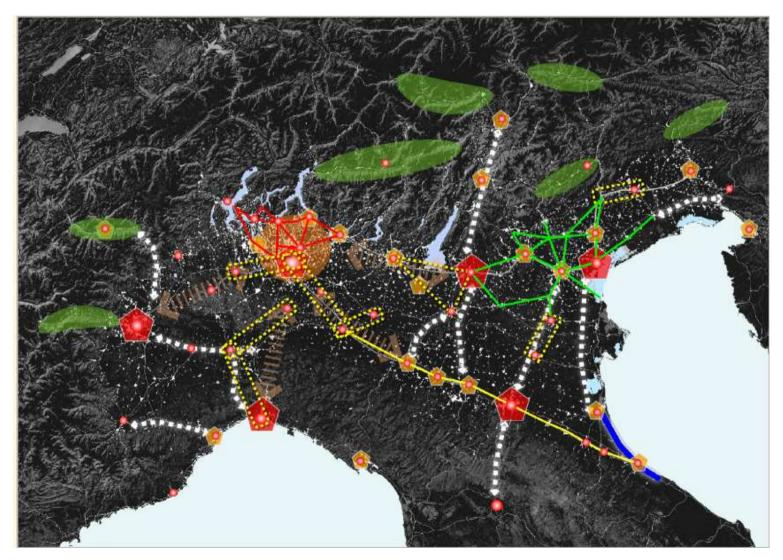




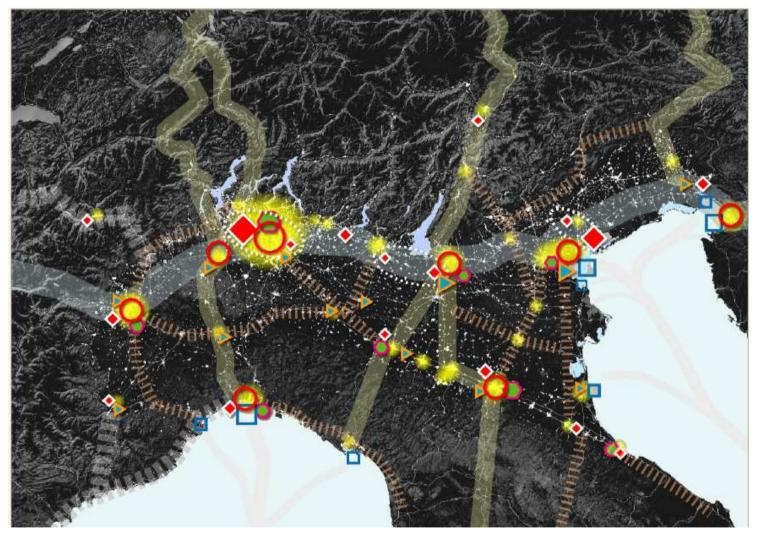














- exchange of experiences and best practices in spatial development issues,
- development of shared visions embedded in regional planning schemes and programmes,
- cooperation in drafting calls for EU programmes (i.e ESPON)
- exchange of knowledge on particular themes (ecologic networks, infrastructural nodes, etc.)
- definition of a common jargon
- awareness raising of common problems and strengths.





























Municipalities towards a common vision – Gardena 2040

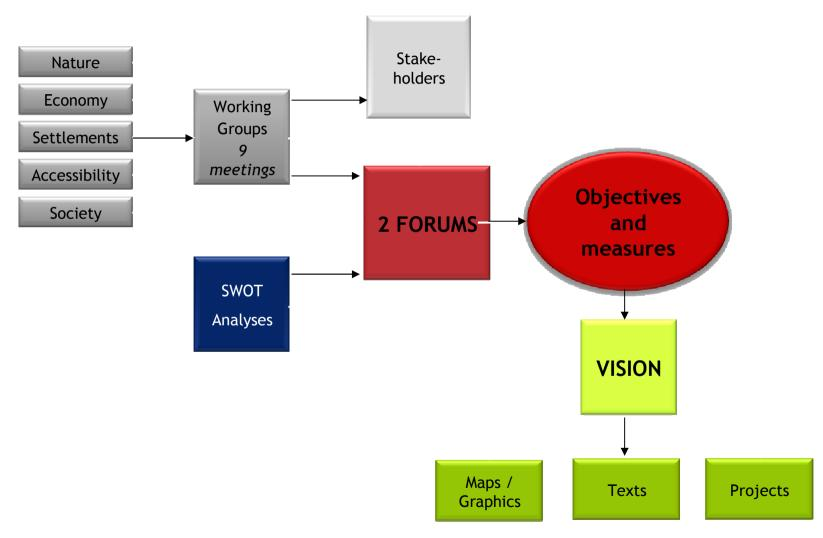
- CONSISTENCY of the different approaches and in the long term
- COHERENCE between scales and layers
- CREATIVITY of possible solutions
- COMMUNICATION and COOPERATION between actors
- CONSENS of all relevant parties
- CONNETTIVITY of the various part of a unique territorial system
- CONTEXT as a functional unit



Territorial Cohesion









Municipalities towards a common vision – Gardena 2040

Discussion on

potentials and

issues



possible future development scenarios

Identification of

Formulating main goals

SIEDLUNG/INFRA



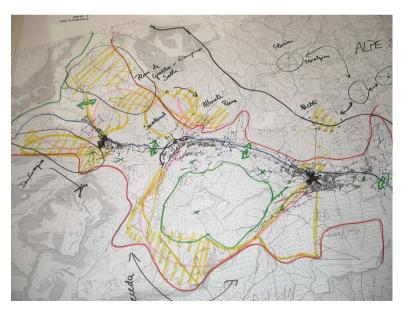


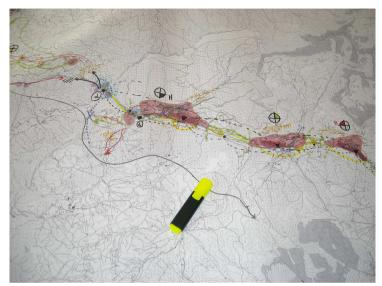



Municipalities towards a common vision – Gardena 2040



Preparing the action plan and the legal framework









Territorial Cooperation Needs and Perspectives

Conclusions

Effective and efficient territorial cooperation needs modern **spatial planning** which requires to:

- •involve **spatial planners** on all levels
- start informal processes with local stakeholders
- identify the relevant territory and its vocations
- integrate sectors and levels
- agree on a common shared vision

Thank you!

